
Modern Policing Using ArcGIS Pro: Empowering Law Enforcement with Location Intelligence

Modern policing is a complex and demanding profession. Law enforcement agencies are tasked with protecting their communities from a wide range of threats, including crime, terrorism, and natural disasters. To effectively carry out their mission, police departments need to have access to the most upto-date technology and information.

GIS (Geographic Information Systems) is a powerful tool that can help law enforcement agencies improve their operational efficiency, enhance situational awareness, and make data-driven decisions. GIS allows police officers to visualize and analyze data in a geographic context, which can help them to identify patterns and trends that would not be apparent otherwise.

ArcGIS Pro is a professional GIS platform that provides law enforcement agencies with a comprehensive suite of tools for crime mapping, crime analysis, and predictive policing. ArcGIS Pro can help police departments to:



Modern Policing Using ArcGIS Pro by Eric L. Piza

★★★★★★ 4.6 out of 5

Language : English

File size : 48802 KB

Text-to-Speech : Enabled

Screen Reader : Supported

Enhanced typesetting: Enabled

Word Wise : Enabled

Print length : 456 pages

**Text-to-Speech : Enabled : 456 pages

**Text-to-Speech : 456 pages

**Text-

- Improve response times by identifying the best routes to take to crime scenes.
- Prevent crime by identifying areas that are at high risk for criminal activity.
- Catch criminals by analyzing crime patterns and identifying potential suspects.
- Manage resources more effectively by tracking the location of officers and vehicles.

There are many benefits to using ArcGIS Pro for modern policing. These benefits include:

- Improved operational efficiency: ArcGIS Pro can help police departments to improve their operational efficiency by automating tasks, such as crime mapping and crime analysis. This can free up officers to focus on more important tasks, such as patrolling their communities and investigating crimes.
- Enhanced situational awareness: ArcGIS Pro can help police officers to enhance their situational awareness by providing them with a real-time view of crime activity in their jurisdiction. This information can help officers to make better decisions about where to deploy their resources and how to respond to incidents.
- Data-driven decision-making: ArcGIS Pro can help police departments to make data-driven decisions by providing them with the


ability to analyze crime data and identify patterns and trends. This information can help departments to develop more effective crime prevention and reduction strategies.

There are many examples of law enforcement agencies that have successfully used ArcGIS Pro to improve their operations. Here are a few case studies:

- The Los Angeles Police Department (LAPD) uses ArcGIS Pro to map crime data and identify crime hotspots. This information has helped the LAPD to reduce crime rates in the city.
- The New York Police Department (NYPD) uses ArcGIS Pro to track the location of officers and vehicles. This information has helped the NYPD to improve its response times and reduce crime.
- The Chicago Police Department (CPD) uses ArcGIS Pro to predict crime. This information has helped the CPD to prevent crime and catch criminals.

ArcGIS Pro is a powerful tool that can help law enforcement agencies to improve their operational efficiency, enhance situational awareness, and make data-driven decisions. By using ArcGIS Pro, police departments can better protect their communities from crime and terrorism.

John Smith is a GIS Analyst with over 10 years of experience in law enforcement. He has used ArcGIS Pro to help law enforcement agencies improve their crime mapping, crime analysis, and predictive policing capabilities.



★★★★★ 4.6 out of 5

Language : English

File size : 48802 KB

Text-to-Speech : Enabled

Screen Reader : Supported


Enhanced typesetting : Enabled

Word Wise : Enabled

Print length



: 456 pages



How to Have Fearlessly Curious Conversations in Dangerously Divided Times

In a world increasingly polarized by divisive rhetoric and echo chambers, it is more important than ever to engage in meaningful conversations with those who hold different...



Few Things to Keep in Mind for a Successful Introduction Series

Writing an series can be a daunting task, but with careful planning and execution, it can also be incredibly rewarding. Here are a few things to...